## THE NEED...

PROPOSED

FUNDING is the largest obstacle between St. Charles Parish and a complete, functional outer hurricane protection levee system for ALL its residents.

Local funds used for levee construction and operation and maintenance of existing infrastructure have traditionally come from the general fund and/or Public Works drainage.

Now, the parish is seeking a 4-mill property tax to provide a new, dedicated source of funding that will set the parish on a sustainable path to achieve full

PF

PUI

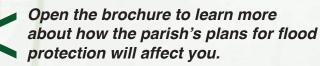
LA

GAUC



protection within the next 10 to 15 years.

We know that **flood protection** will continue to be a major need in St. Charles Parish. Recent hurricanes have shown us the vulnerabilities that exist on both sides of the river. *Federal dollars are NOT available.* 



**ON THE COVER:** Hurricane Katrina bears down on Louisiana in 2005; the fiercest part of the storm narrowly missing St. Charles Parish. **ON THIS PAGE:** Airline Highway, a major evacuation route, threatened by floodwaters during Hurricane Isaac in 2012.

#### #scpFundingTheFuture | scpfundingthefuture.com

This public document was published at a total cost of approximately \$0.19 per copy, not including postage. 22,626 copies of this document were published at a cost of \$4,230.70. This document was produced by the St. Charles Parish Office of Public Information to inform citizens of government affairs.

**Charles Parish Public Information Office** 

River Road ille, LA 70057

45

Box 302

LLOGO

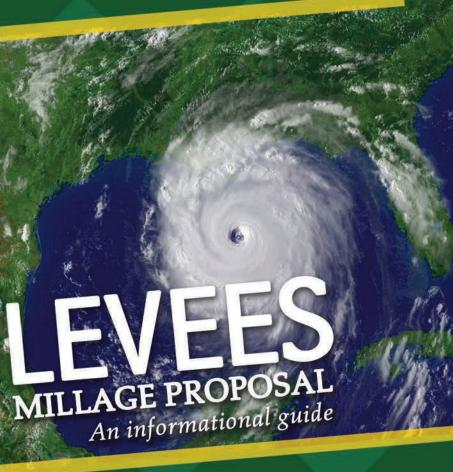
STAT

PUM

# LOCAL POSTAL CUSTOMER

**VOTE!** Early Voting: April 18 - April 25 Election Day: May 2 FIND MORE INFORMATION ABOUT UPCOMING PARISH MILLAGE PROPOSALS AT SCPFUNDINGTHEFUTURE.COM

On <u>May 2</u>, St. Charles Parish voters will decide the funding future of levee projects to protect <u>ALL</u> residents on both the West and East Banks...



### ELECTION DAY: MAY 2 EARLY VOTING: APRIL 18 - APRIL 25



## WHAT IT MEANS FOR YOU...

#### This proposal will cost \$36 per year for the

average homeowner\* in St. Charles Parish, which is less than a normal tank of gas. In August 2015, the St. Charles Parish Council is set to roll back the road lighting millage by 0.4 mills, reducing the total impact of the proposal to 3.6 mills.

#### WITHOUT THE MILLAGE...

St. Charles Parish has enough funds to complete the majority of the earthen portion of the Ellington Reach of the West Bank Hurricane Protection Levee and the remainder of the Willowridge Reach and pump station. After that, funds will have been exhausted and **NO WORK** will be able to be completed on levees in the parish. Operation and maintenance of existing levees will continue to be funded out of the general fund and Public Works budget, reducing available money for interior drainage needs.

# FINANCIAL OUTLOOK...

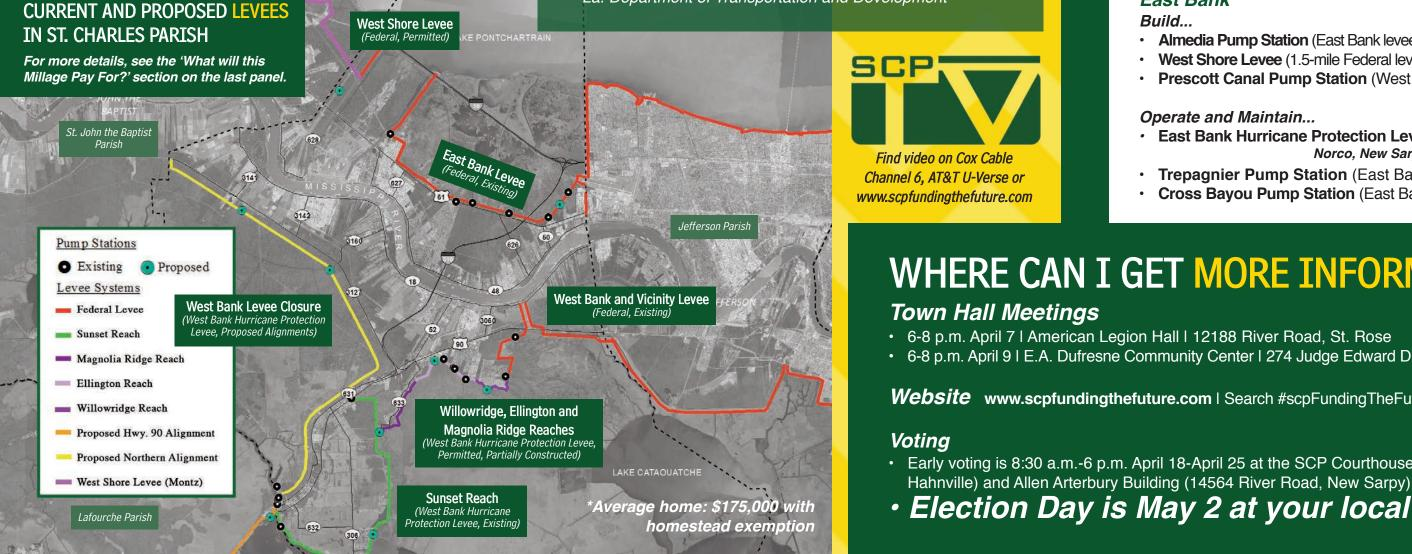
While the millage is slated to bring in **\$4.8 million** in its first year, parish leaders will be able to leverage revenue to sell bonds and provide matches for construction grants.

#### By 2026, the parish could generate \$157-270 million\*

for levee construction. The parish will continue to work with the Louisiana Coastal Protection and Restoration Authority (CPRA), Lafourche Basin Levee District and Pontchartrain Levee District to provide for cost shares.

#### \* This amount leverages local funds with other available funding from sources such as:

- The BP RESTORE Act
- Gulf of Mexico Energy Security Act (GOMESA)
- FEMA Hazard Mitigation grant funding
- Louisiana State Capital Outlay
- Coastal Protection and Restoration Authority
- La. Department of Transportation and Development





## What will this Millage Pay For?

#### West Bank

Ellington Reach (3.1-mile levee, 4 t-walls, 1 new pump station) Lulina

Magnolia Ridge Reach (Improve existing 3-mile levee, 1 new pump station, 1 t-wall, gate at Paradis Canal) Boutte Sunset Reach (Improve existing 13-mile levee, 1 new Paradis, Bayou Gauche, Des Allemands pump station) West Bank Levee Closure (Construct flood gate / pump station at Bayou DA w/ closure via Hwy. 90 Alignment or closure via Northern Alignment w/ 2 new pump stations)

#### Operate and Maintain...

West Bank and Vicinity Levee (1-mile levee, 3 flood / Ama railroad gates - Federal project) Willowridge Reach (2.3-mile levee, 1 new pump station) Luling

#### East Bank

Almedia Pump Station (East Bank levee - cost share) St. Rose West Shore Levee (1.5-mile Federal levee - cost share) Montz **Prescott Canal Pump Station** (West Shore levee) Montz

#### **Operate and Maintain...**

East Bank Hurricane Protection Levee (Federal project) Norco, New Sarpy, Destrehan, St. Rose **Trepagnier Pump Station** (East Bank levee) Norco Cross Bayou Pump Station (East Bank levee) Destrehan

# WHERE CAN I GET MORE INFORMATION?

6-8 p.m. April 9 | E.A. Dufresne Community Center | 274 Judge Edward Dufresne Pkwy., Luling

Website www.scpfundingthefuture.com | Search #scpFundingTheFuture on social media

• Early voting is 8:30 a.m.-6 p.m. April 18-April 25 at the SCP Courthouse (15045 River Road,

• Election Day is May 2 at your local precinct